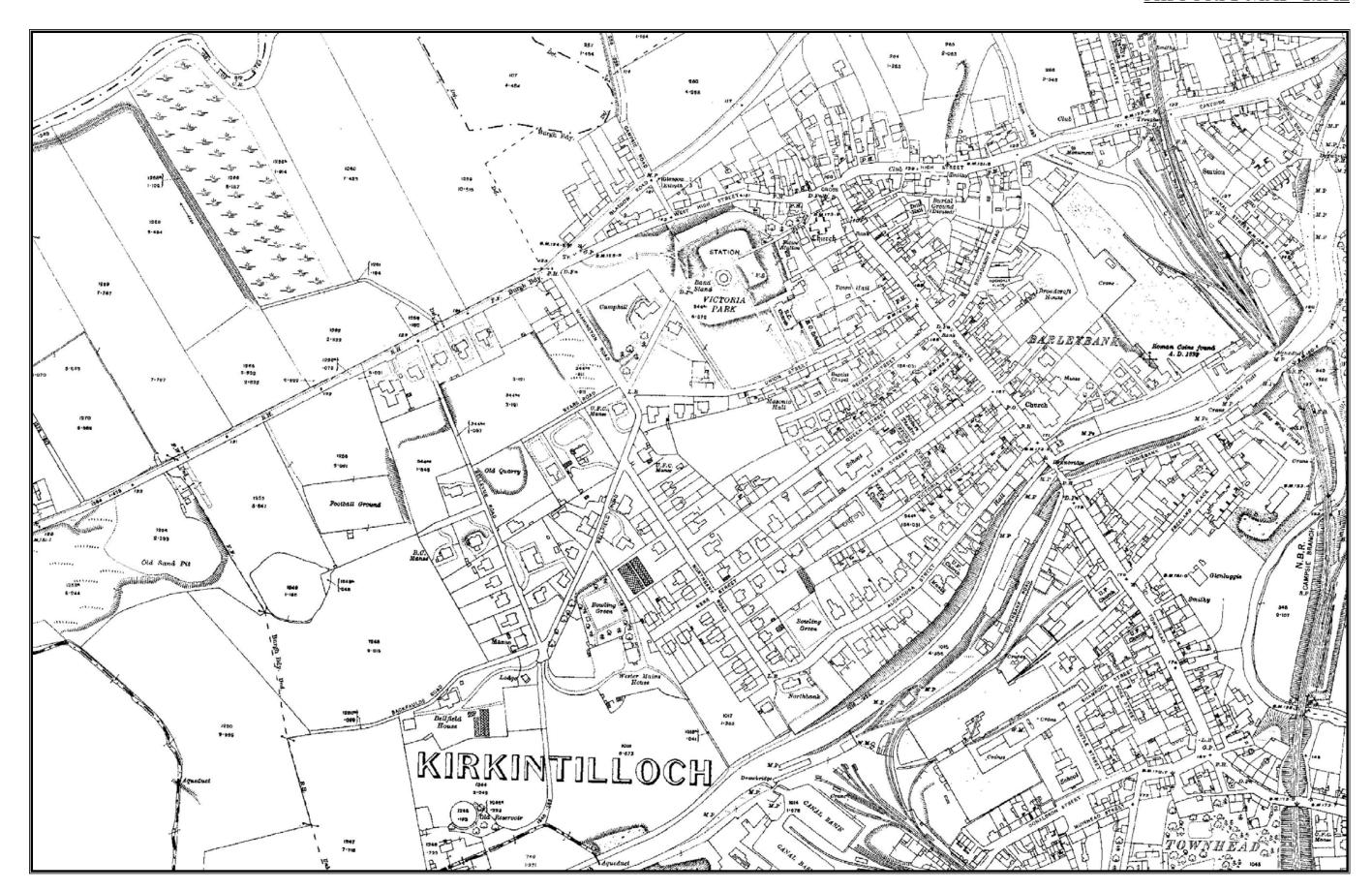
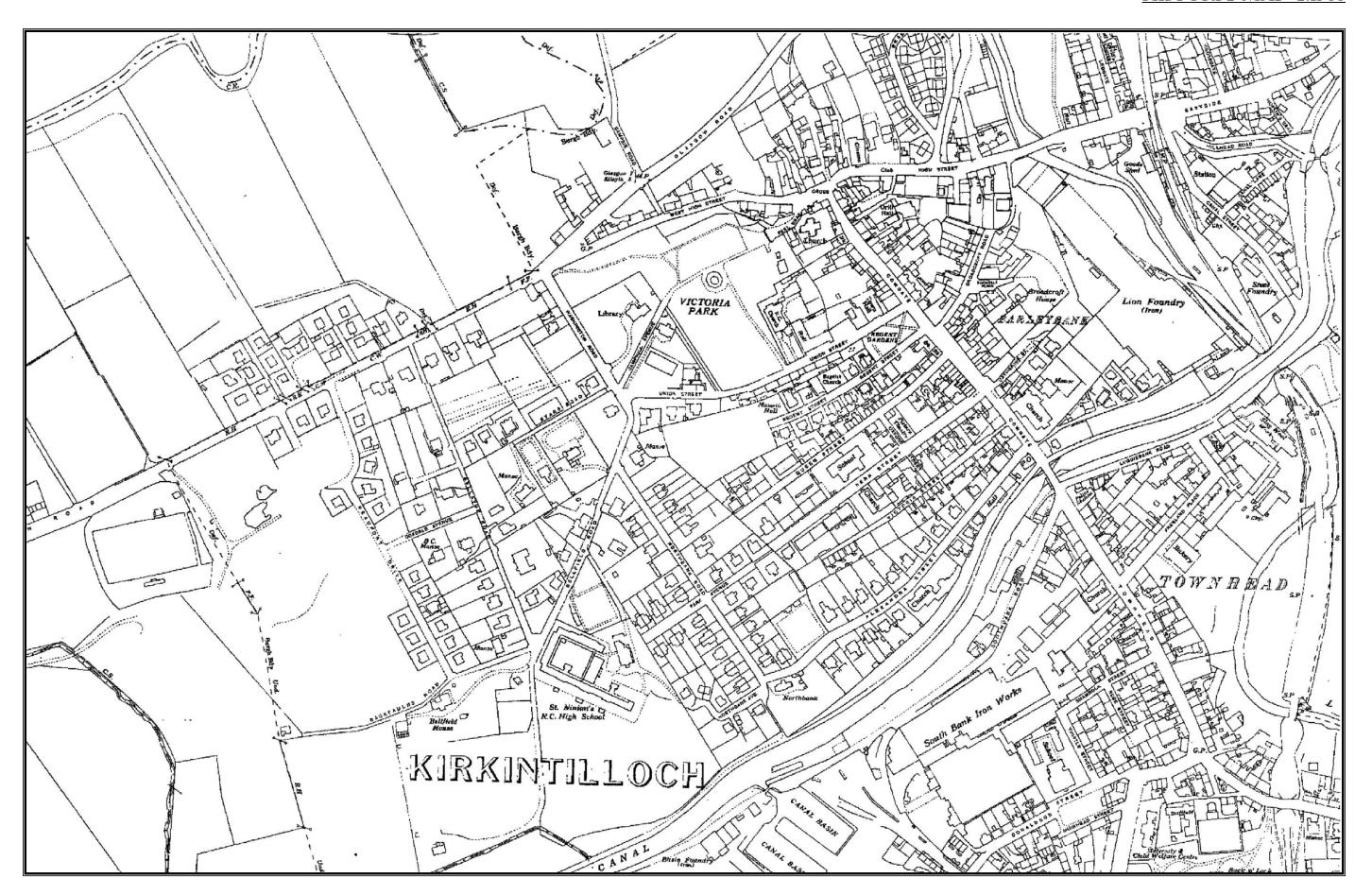
HISTORIC MAP C.1912

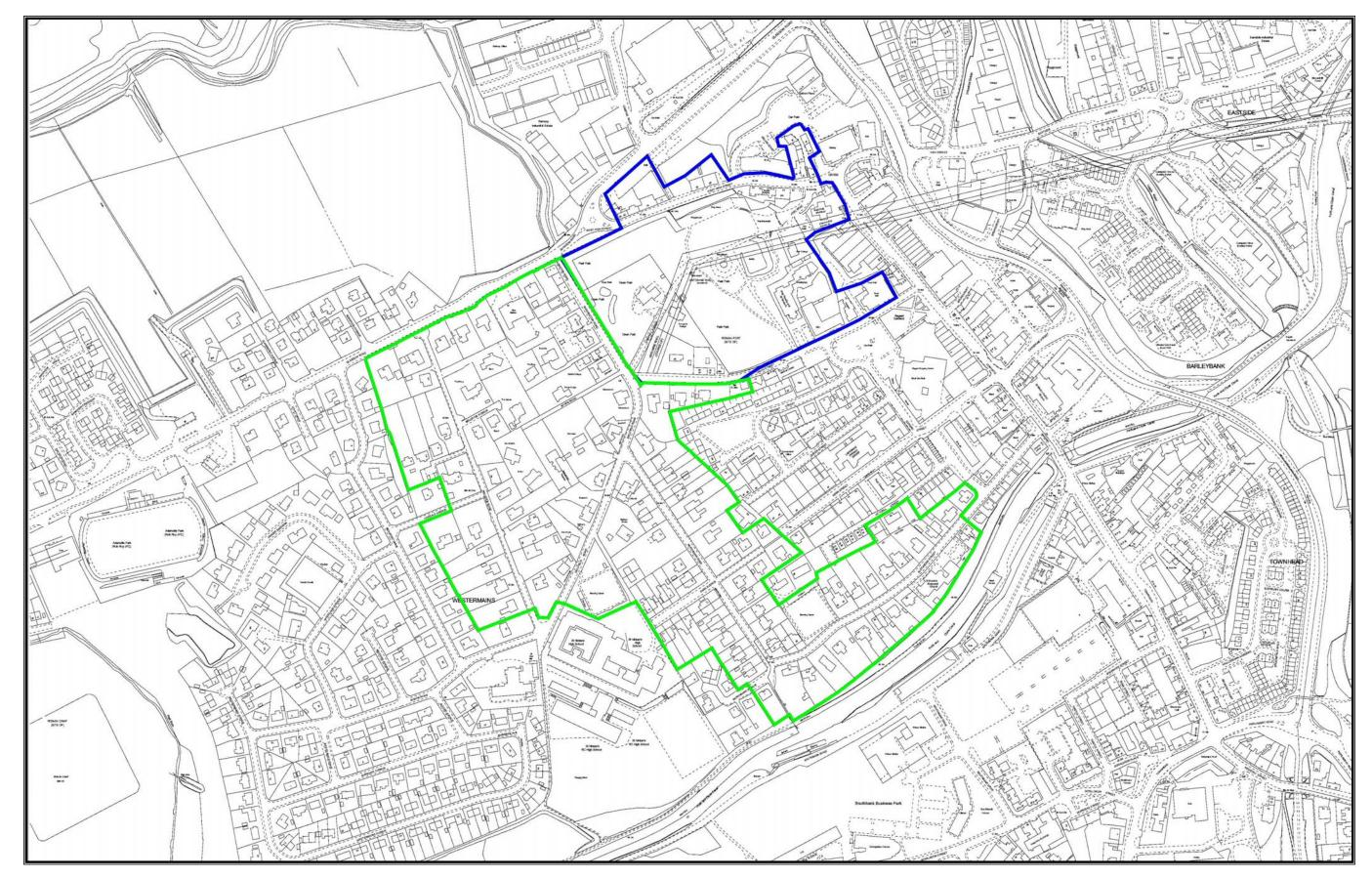


MAP 3

HISTORIC MAP C.1933

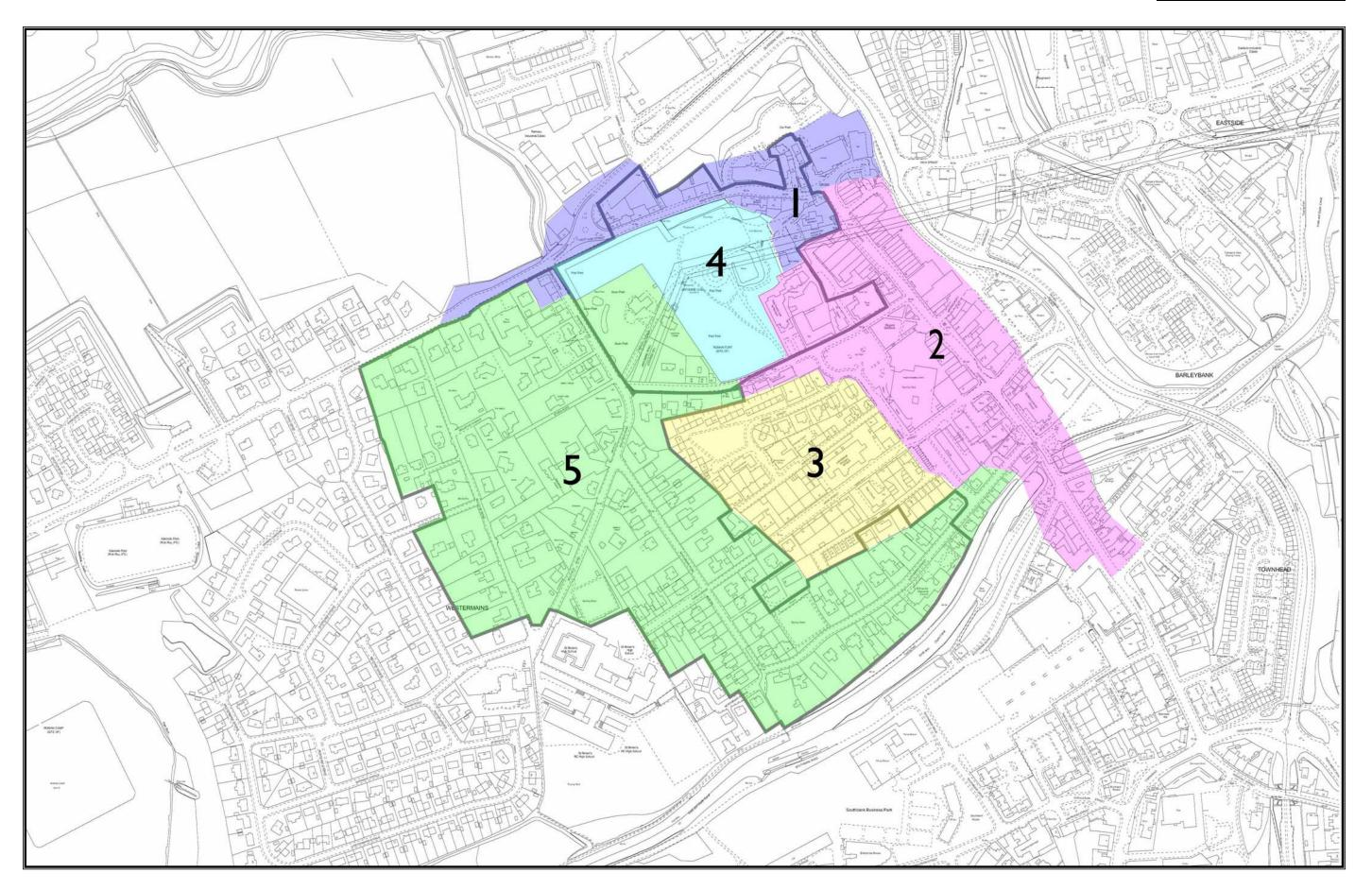


PRESENT DAY MAP
SHOWING CONSERVATION AREA (BLUE)
AND TOWNSCAPE PROTECTION AREA (GREEN)



Reproduced by permission of Ordnance Survey on behalf of The Controller of Her Majesty's Stationery Office. ©Crown Copyright. All Rights Reserved. East Dunbartonshire Council Copyright Licence no 100020774. Robin Kent Ltd Licence no AR100031346.

CHARACTER AREAS



PROPOSED CONSERVATION AREA BOUNDARY

